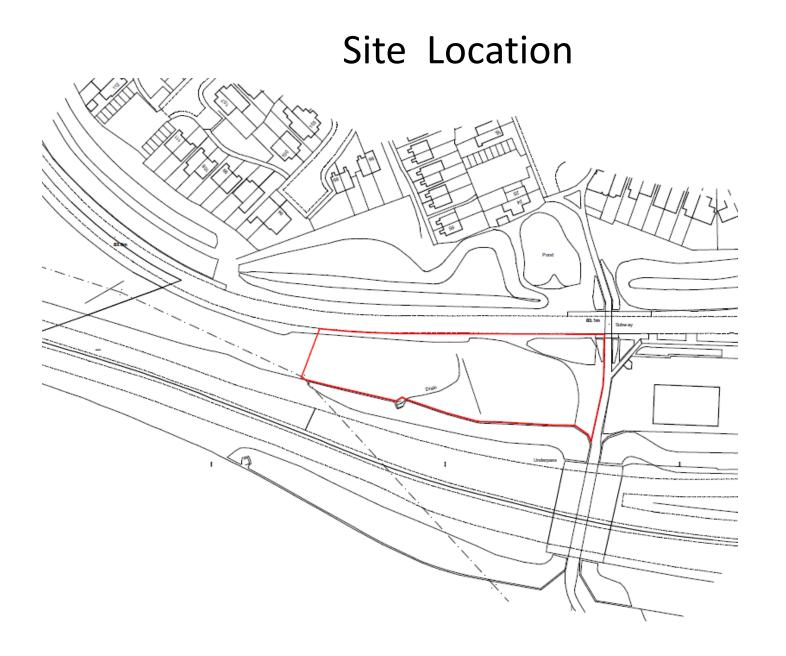
21/00615/FUL

Land at Paper Mill Drive, Church Hill South, Redditch

Erection of 9 new dwellings

Recommendation: grant subject to conditions

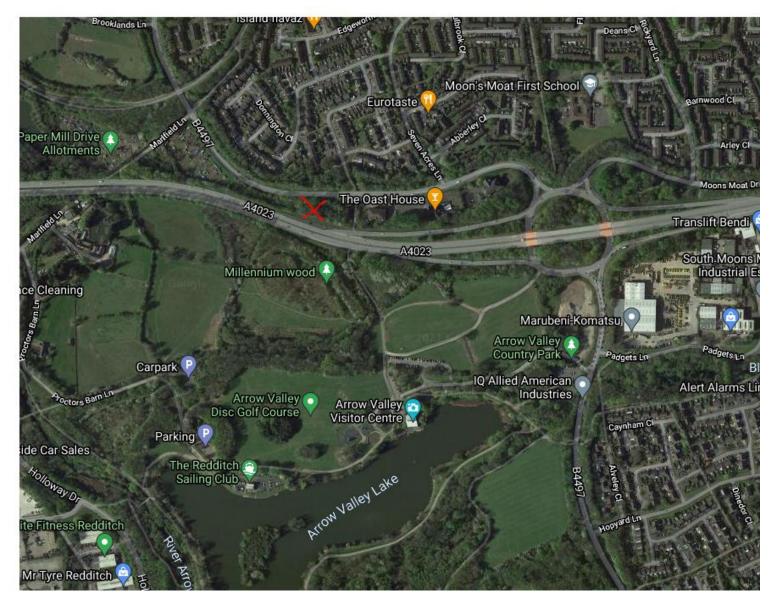




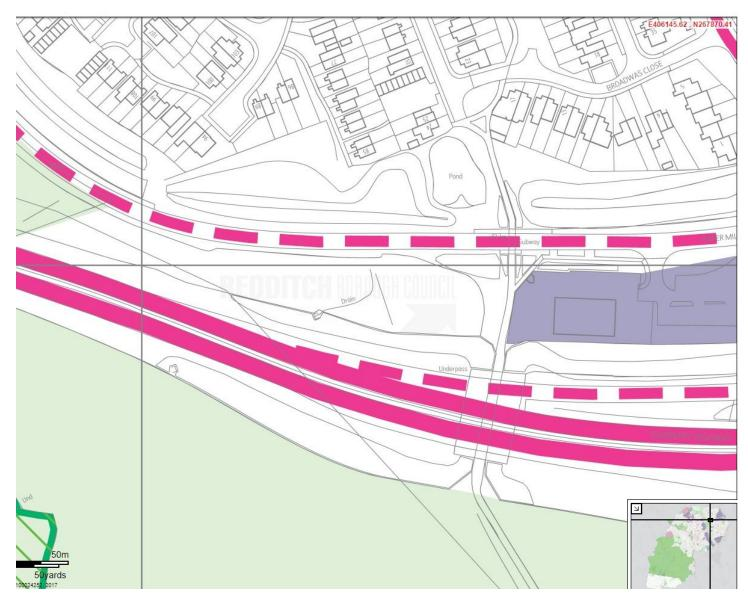
Satellite View



Aerial view



Planning Policy Land Designation






View of 3 Paper Mill Drive and tactile crossing



underpass



View of site looking west



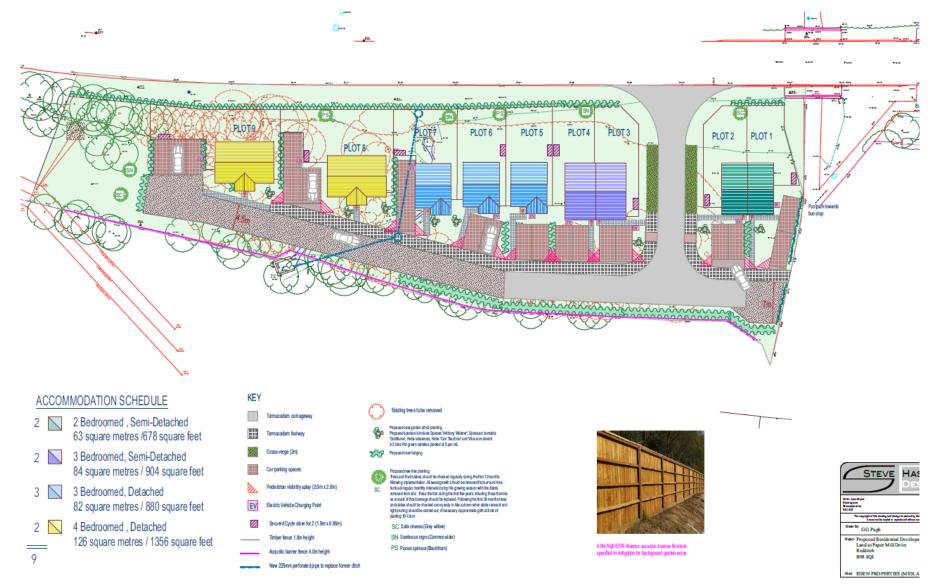
View looking east



View of site from Paper Mill Drive







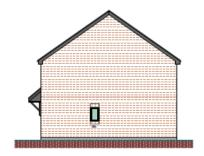
Plots 1 and 2



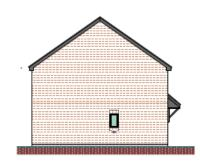
FRONT ELEVATION SCALE 1:100



REAR ELEVATION SCALE 1:100

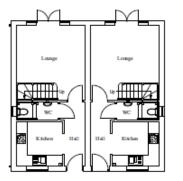


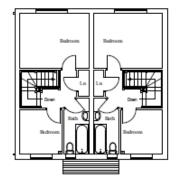
RIGHT ELEVATION Scale 1:100



LEFT ELEVATION Scale 1:100 GROUND FLOOR PLAN SCALE 1:100

FIRST FLOOR PLAN SCALE 1:100





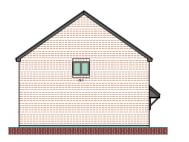
Plots 3 and 4



FRONT ELEVATION SCALE 1:100



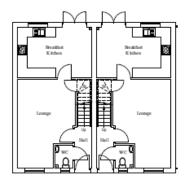
REAR ELEVATION SCALE 1:100



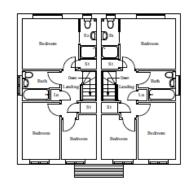
LEFT ELEVATION SCALE 1:100



GROUND FLOOR PLAN SCALE 1:100



FIRST FLOOR PLAN SCALE 1:100



Plots 5, 6 and 7



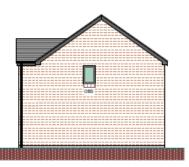
FRONT ELEVATION SCALE 1:100



REAR ELEVATION



LEFT ELEVATION Scale 1:100

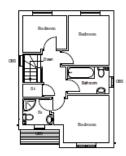


RIGHT ELEVATION

GROUND FLOOR PLAN SCALE 1:100



FIRST FLOOR PLAN SCALE 1:100



Plots 8 and 9



FRONT ELEVATION SCALE 1:100



RIGHT ELEVATION SCALE 1:100



LEFT ELEVATION SCALE 1:100

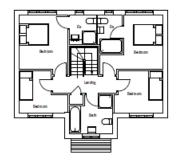


REVISIONS:

GROUND FLOOR PLAN SCALE 1:100

FIRST FLOOR PLAN SCALE 1:100





Р

Refuse vehicle tracking (in- top, out-bottom)

